Dead Seabirds along European coasts, 1987 and 1988.

RESULTS OF THE INTERNATIONAL BEACHED BIRD SURVEY

DODE ZEEVOGELS OP DE EUROPESE KUST, 1987-1988; RESULTATEN VAN DE INTER-NATIONALE OLIESLACHTOFFERTELLINGEN.

> Henrik Skov, Finn Danielsen & Jan Durinck, Danish Ornithological Society/Ornis Consult, Copenhagen.

Introduction

Coordinated nationwide surveys of beached dead seabirds have been carried out late February along the coasts of northwestern Europe in 1987 and 1988. These surveys are a continuation of an effort started in 1972, and have been performed in many countries. The Royal Society for the Protection of Birds (RSPB) in Great Britain coordinated the International Beached Bird Survey until 1986, when the Society also decided to stop surveying British coasts. As surveys continued on the continental coasts in 1987, the Danish Ornithological Society took over the role of summing up and linking together the data from different national surveys. The main aim of the International Survey is to study the mortality of wintering seabirds in the North Sea, the English Channel, the Atlantic coast and the Bay of Biscay. Areas of the Baltic are now included for the part bordering the North Sea (Kattegat and the Belts), but the coast of the rest of the Baltic will hopefully be included in future surveys. In the long term we wish to explore the possibilities within this large scale census to monitor impacts of marine pollution on seabirds as well. A coordinated survey of beached seabirds along the coasts of the Baltic Sea, the North Sea and the Bay of Biscay is the only way of comparing causes and extent of seabird mortality.

The aim of this paper is to give a short review of the results of the two counts in 1987 and 1988, focussing on differences and similarities in species composition and densities of dead seabirds.

Material

The surveys were undertaken during the last weekends of February 1987 and 1988. Approximately 2,000 kilometres of beach were covered during the two surveys (table 1). The national coordinators were:

Sweden: westcoast (only 1987); Rory P. Wilson, Deutsche Hydrographische Institut, Kiel, West Germany.

Norway: southcoast; Eirik Jacobsen, Hafrsfjord, Norway.

SULA 3(1):9-19 (1989)

Denmark: Henrik Skov, Danish Ornithological Society, Copenhagen, Denmark.

West Germany: Schleswig Holstein; Eike Hartwig, Verein Jordsand, Ahrensburg, West Germany; Nieder Sachsen; Eckart Schrey, Metjendorf, West Germany.

Netherlands: Kees Camphuysen, Nederlands Stookolieslachtoffer Onderzoek, Zaandam, Netherlands.

Belgium: (only 1987); Jan Verboven, Gent, Belgium.

France: Normandy; Francois Leclerc, GON, CAEN-CEDEX; Bretagne (not yet received); Jean-Claude Linard, SEPNB, Brest, France.

Spain: Francisco Arcos, Grupo Erva, Vigo, Spain.

table 1. Coverage (kilometres of beach surveyed) in the International Surveys in February 1987 and 1988. Onderzochte hoeveelheid kilometers gedurende de internatio-

sector		1987	1988	
Sweden		30	0	
Norway		6	21	
Denmark		531	514	
West Germany	Schl.Holstein	365	350	
	Nieder Sachsen	60	221	
Netherlands		371	271	
Belgium		30	0	
France	Normandy	326	376	
	Bretagne	not r	eceived	
Spain	-	180	61	
Total number		1,899	2,053	

tabel 1. nale tellingen in februari 1987 en 1988.

Weather

The weather situation in western Europe in both winters was guite different. In 1987 the winter was characterized by very low temperatures, particularly in January. Most of the Baltic and coastal areas in the northern part of the North Sea were seriously ice-covered. In 1988 the winter was very mild, and rainy weather predominated throughout the season.

Oil incidents

No large scale oil pollution incidents were experienced during one of the two winters. A small oil spill from a fishing vessel killed at least 6,000 birds in the Dutch Wadden Sea in January/February 1987. The majority of the casualties were Common Eiders Somateria mollissima. Wildfowl and waders were found oil, indicating that the mudflats had been oil contaminated (Engelen 1987). In January 1988 an ore-carrier leaked 350 tonnes of oil off the Dutch coast, nearby important concen-

SULA 3 (1)

trations of seaducks. About 4,000 birds were found beached, and a total number of 5,000-5,500 birds are estimated to have been killed (Camphuysen <u>et al.</u> 1988). Only the first incident has affected the number of oiled birds recorded in the Dutch surveys. In western Danish waters in 1987, and off Normandy in 1988, oil pollutions without known sources were experienced shortly before the surveys.

Results and discussion

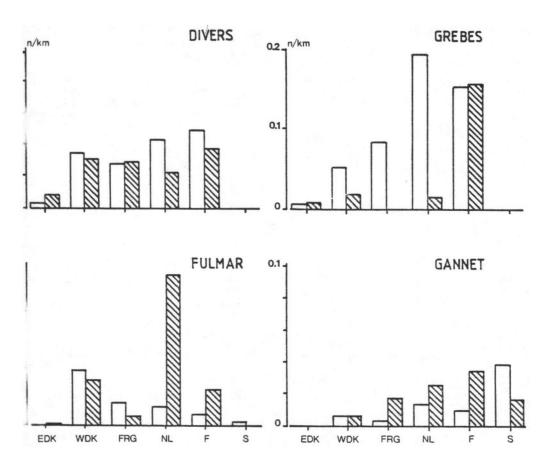
The densities of corpses recorded in 1987's and 1988's International Surveys are shown in figures 1 to 4. Only areas with large samples are shown here. The total number of birds found dead are listed in appendix 1.

Coastal species (divers, grebes (figure 1) and Eider Somateria mollissima and scoters Melanitta spp. (figure 2)) were generally found beached in considerably higher densities in 1987 than in 1988 along the southern coasts of the North Sea. This may reflect a combination of many factors: changes in the distribution of the wintering populations in western Europe in 1987's severe winter compared with 1988's mild winter, increased energy requirements in 1987 (in areas with low capacity), and the apparently higher rate of oil pollution in 1987. Increased densities of beached seaducks along northern North Sea coasts and the Baltic region in 1988 support the idea, that these waterfowl were more common in the southern North Sea during the severe winter of 1987, when most of the Baltic and Danish west coast were ice-covered. Surveys of waterfowl in the Danish sectors further support this for the scoters. In 1988 the wintering populations of Common Scoter Melanitta nigra and Velvet Scoter M. fusca moved from areas of the Wadden Sea to the ice-free Kattegat, changing the population here from 50,000 in 1987 to at least 500,000 in 1988 (Laursen et al. 1987, Laursen et al. 1988, Skov et al. 1988). With respect to the grebes, the distinct decrease in numbers on the coast of the Wadden Sea in 1988 compared with 1987, may have been the result of a change in main wintering haunts for both Great Crested Grebe Podiceps cristatus and Red-necked Grebe P. grisegena, from fresh water to marine habitats. In Normandy, no difference in the number of beached grebes was recorded between the years.

Mass-mortality was also recorded for many species of wildfowl in 1987 (figure 2). In the Baltic, Mute Swan Cygnus olor had severe problems, and in the Wadden Sea area geese, dabbling ducks and Shelduck Tadorna tadorna died in high numbers in 1987.

One of the most striking results was the mass mortality of waders in 1987 (figure 3). This mortality was especially recorded in the Wadden Sea area, but apparently also occurred further south in the English Channel. Records of many waders beached in Spain may be linked to this mortality. An extreme weather situation in January 1987 made strong and cold winds, originating in the Arctic, penetrating deep south, hitting most of western Europe. The Oystercatcher Haematopus ostralegus was the main victim; tens of thousands were recorded on a coldrush along the Dutch coast (Keijl & Mostert 1988). An investigation of dead Oystercatchers sampled on the island Norderney (West German Wadden Sea) showed that the birds had lost between 36 and 39 percent of their normal weight (Temme & Ger β 1988).

The pelagic seabirds, which main wintering habitats are in deeper waters, in general showed a different trend. Kittiwake Rissa tridactyla, Razorbill Alca torda (figure 3), and Guillemot Uria aalge (figure 4) were recorded in higher numbers all over the coast of northwestern Europe in 1988 compared with 1987. This difference is very difficult to



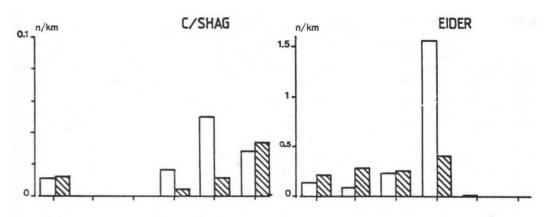
- figure 1. Densities (n/km) of divers Gaviidae, grebes Podicipedidae, Fulmar Fulmarus glacialis, and Gannet Sula bassana found beached along selected coasts of northwestern Europe, February 1987 (white) and 1988 (hatched). BDK Baltic Denmark, WDK west coast Denmark, FRG West-Germany (Schleswig-Holstein), NL Netherlands, F Normandy, France, S Spain.
- figuur 1. Dichtheden (kilometergemiddelde) duikers, futen, Noordse Stormvogels and Jan van Genten gevonden op geselecteerde kustgebieden in Noordwest Europa in februari 1987 (wit) en 1988 (gestreept). BDK Denemarken, Oostzeekust, WDK Denemarken westkust, FRG West-Duitsland (Schleswich-Holstein), NL Nederland, F Normanië, Frankrijk, S Spanje.

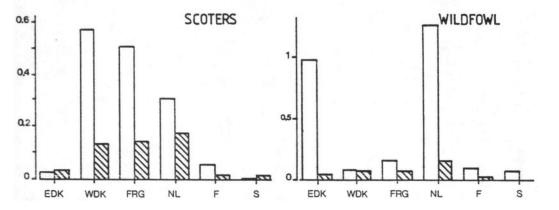
- table 2. Proportions oiled (if n ≥ 10) of selected species in four regions as a result of the International beached bird surveys, 1987-88. Baltic: E Denmark and Sweden; NE North Sea: S Norway, W Denmark and Schleswig Holstein; SE North Sea: Nieder Sachsen, Netherlands, Belgium; Bay of Bişcay: Spain.
- tabel 2. Aandeel met olie besmeurde individuen (n ≥ 10) bij enkele belangrijke soorten/groepen in vier deelgebieden als resultaat van de Internationale stookolieslachtoffertellingen van 1987 en 88.

SECTO	DR	Balti	ic	NE North	Sea	SE North	Sea	Bay o Bisca	
livers	1987	-		90	\$	85	¥		
	1988	-		70	*	-		-	
grebes	1987	-		97	*	67	8	-	
	1988	-		-		-		-	
Fulmar	1987	-		61	8	20	8	-	
	1988	-		55	\$	57	8	-	
Eider	1987	62	\$	66	8	70	8	-	
	1988	34	\$	41	+	33	\$	-	
scoters	1987	-		84	\$	84	8	-	
	1988	84	\$	66	8	85	8	-	
wildfowl	1987	26	\$	36	\$	39	\$	-	
	1988	-		8	8	3	8	0	8
vaders	1987	-		30	*	1	8	1	8
	1988	-		13	8	9	\$	-	-
Larus spp	1987	26	Ł	67	8	26	\$	14	Ł
	1988	10	*	47	8	13	*	19	\$
(ittiwake	1987	-		84	ł	77	8	-	•
	1988	-		75	*	82	\$	-	
Razorbill	1987	-		-		100	8	-	
	1988	-		66	8	88	\$	54	\$
Guillemot	1987	-		96	\$	95	8	29	-
	1988	-		68	*	79	-	82	-
L. Auk	1987	-		98	*	-	-	-	•
	1988	-		62	\$	-		-	
Puffin	1987	-		-		-		46	\$
	1988			-		-		100	-

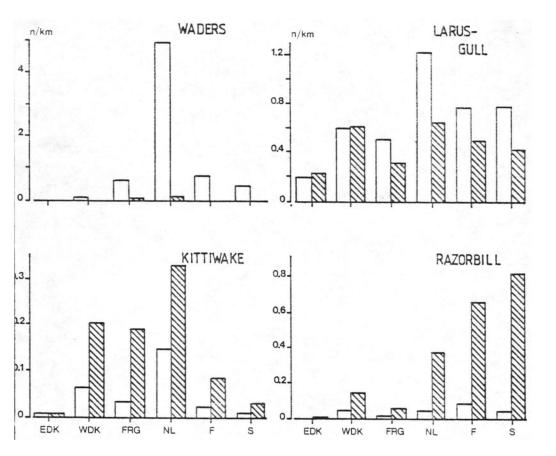
interpret, since apparently there was a decrease in oil-contamination of these species. Changes may have taken place in the main direction of currents from offshore parts of the North Sea, as a result of a change from winds from mainland Europe in 1987 to westerly winds in 1988.Surveys of the offshore populations of seabirds in the North Sea unfortunately were not comparable between the two years, due to large differences in areas covered. The distinct increase in the density of Razorbills in the English Channel and Bay of Biscay is quite remarkable.

The Fulmar Fulmarus glacialis and Gannet Sula bassana (figure 1), Little Auk Alle alle and Puffin Fratercula arctica (figure 4) differ from the above group of species. The Fulmar was abnormally common in the southern North Sea in winter 1988, and was found beached in high densities (<u>cf.</u> Camphuysen & Keijl 1988). Most of the birds were recorded oiled (57% in the Netherlands, n = 72). The Gannet was recorded in the highest densities along the southern coasts in both years, though

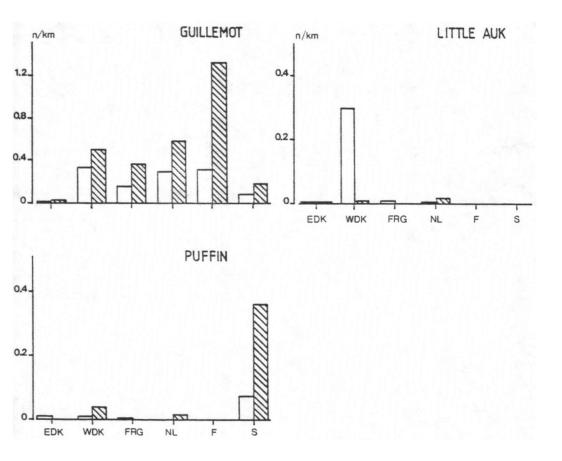




- figure 2. Densities (n/km) of Cormorant/Shag Phalacrocoracidae, Eider Somateria mollissima, scoters Melanitta spp. and other wildfowl Anatidae found beached along selected coasts of northwestern Europe, February 1987 (white) and 1988 (hatched). See figure 1. for conventions.
- figuur 2. Dichtheden aalscholvers, Eidereenden, zeeëenden en ander waterwild gevonden op geselecteerde kustgebieden in Noordwest Europa in februari 1987 (wit) en 1988 (gestreept). Zie verder figuur 1.



- figure 3. Densities (n/km) of waders, Larus-gulls Larus spp., Kittiwakes Rissa tridactyla, and Razorbills Alca torda found beached along selected coasts of northwestern Europe, February 1987 (white) and 1988 (hatched). See figure 1. for conventions.
- figuur 3. Dichtheden steltlopers, Larus-meeuwen, Drieteenmeeuwen en Alken gevonden op geselecteerde kustgebieden in Noordwest Europa in februari 1987 (wit) en 1988 (gestreept). Zie verder figuur 1.



- figure 4. Densities (n/km) of Guillemot Uria aalge, Little Auk Alle alle, and Puffin Fratercula arctica found beached along selected coasts of northwestern Europe, February 1987 (white) and 1988 (hatched). See figure 1. for conventions.
- figuur 4. Dichtheden Zeekoeten, Kleine Alken en Papegaaiduikers gevonden op geselecteerde kustgebieden in Noordwest Europa in februari 1987 (wit) en 1988 (gestreept). Zie verder figuur 1.

SULA 3 (1)

relatively higher on North Sea coasts during 1988. Within the study area, the Little Auk only winters in high numbers in the northernmost part (Skagerrak and the Norwegian coast; Tasker <u>et al.</u> 1987, Follestad in litt., Skov, Durinck and Danielsen <u>in litt.</u>). The numbers recorded on the south Norwegian (0.17 and 0.62/km in 1987 and 1988 respectively; appendix 1) and northwest Danish coast (figure 4) reflect this pattern of distribution. The Puffin winters only in low numbers in the eastern sector of the North Sea (Tasker <u>et al.</u> 1987), so few carcasses of this species are normally found beached along mainland coasts of this area. In Spain more birds beached in 1988 than in 1987, perhaps as a result of increased oil pollution (46% oiled in 1987, 100% oiled in 1988).

Porportions oiled

A general account of the impact of offshore oil pollution in Europe from the winter 1987 to 1988 is given in table 2. From Normandy, unfortunately, data on oil fouling have not yet been received. During the 1987 survey, extremely high proportions were recorded oiled for most seabirds in the North Sea and in the Kattegat. The proportion of oiled corpses was so high, that oil pollution must have had a severe impact on the mortality of divers, grebes, seaduck, and auks wintering in the continental part of the North Sea. Wildfowl, with normal foraging habitats close to or at the shoreline, and waders had surprising high oil-rates in the Wadden Sea in 1987. These species may well have been forced by the heavy ice-cover to feed in areas of relatively high water level.

In 1988, the proportion of oiled corpses was consideravly lower in most species. Lower proportions were not found in the Fulmar and Kittiwake, though. In the Netherlands the scoters had a similar high rate of oiling compared with 1987, perhaps as a result of the leakage of oil from the carrier mentioned above. Compared with the results of the International beached bird surveys from 1971-81 (Stowe 1982), it seems that the level of impact on wintering seabirds in the southeastern North Sea (Normandy, Belgium, the Netherlands and Nieder Sachsen) from oil pollution has not changed much, while the level in the northeastern part (Denmark) has increased considerably. On the Spanish coast, the porportion of oiled Guillemots and Puffins in 1988 was twice the mean proportion found in auks on the Spanish coast in 1984-87 (Bermejo 1987).

Acknowledgements

We would like to thank Fransisco Arcos, Kees Camphuysen, Eike Hartwig, Eirik Jacobsen, Francois Leclerc, Jean-Claude Linard, Eckart Schrey, Jan Verboven, and Rory Wilson for their cooperation. Numerous volunteers have participated in these surveys and we would like to thank them all.

Samenvatting In dit verslag worden de resultaten van de Internationale stookolieslachtoffertellingen in februari 1987 en 1988 gepresenteerd. In deze tellingen werd respectievelijk 1.899 en 2.053 km kust onderzocht, en de deelnemende landen waren Zweden (1987), Noorwegen, Denemarken, West-Duitsland, Nederland, België (1987), Frankrijk en Spanje. De weersomstandigheden waren bij beide tellingen sterk verschillend. In 1987 was sprake van een strenge winter en in 1988 was het juist een mild seizoen en regenachtig en winderig weer. De vondsten zijn gepresenteerd in 4 figuren (aantallen per km in Denemarken (Oost-

zeekust en Noordzeekust apart), Duitsland (Sleeswijk-Holstein), Nederland, Frankrijk (Normandië) en Spanje), een tabel met percentages olieslachtoffers (tabel 2) en een appendix waarin de gevonden aantallen voor beide jaren zijn samengevat. In de discussie wordt kort ingegaan op de voor de gevonden patronen verantwoordelijke factoren. Het is duidelijk dat de weersomstandigheden een groot stempel op de resultaten cedrukt hebben. Olieincidenten met bekende oorzaak deden zich voor in 1987 (Nederlandse Waddenzee) en 1988 (Nederlandse Voordelta), en olievervuiling van betekenis zonder dat de oorzaak duidelijk werd is geregistreerd voor de Deense westkust in 1987 en bij Normandië in 1988.

References

- Bermejo, A. 1987. Inspección costera de aves petroleadas. Informe de la
- camapana de febrero de 1987 en las costas espanolas. ICBP/Espana. Camphuysen, C.J., Hart, S. & Zandstra, H.S. 1988. Zeevogelsterfte na olie-lekkage door de ertscarrier MS Borcea voor de Zeeuwse kust, januari 1988. Sula 2(1):1-12.
- Camphuysen, C.J. & Keijl, G.O. 1988. De Nationale Clieslachtoffertellingen van Februari 1987 en 1988. Sula 2(3):73-78.
- Engelen, K.A.M. 1987. Olieslachtoffers in het Waddendistrict, januarifebruari 1987. Sula 1(2):38-43.

Keijl, G.O. & Mostert, K. 1988. Vorsttrek van Scholeksters Haematopus ostralegus langs de kust in 1987. Sula 2(4):113-119.

Laursen, K., Hansen, E.B., Frikke, J., Madsen, J. & Pauli, T 1987. Landsdækkende optælling af andefugle og visse havfugle fra flyvemaskine, januar/februar 1987. Vildtbiologisk Station, Kalø.

Laursen, K., Pihl, S., Hansen, M. & Frikke, J. 1988. Landsdækkende optælling. Unpublished report.

Stowe, T.J. 1982. Beached Bird Surveys and Surveillance of cliff-breeding seabirds. Royal Society for the Protection of Birds, Sandy.

Tasker, M.L., Webb, A., Hall, A.J., Pienkowski, M.W. & Langslow, D.R. 1987. Seabirds in the North Sea. Nature Conservancy Council, Peterborough.

Temme, M. & Gerß, W. 1988. Maße, Gewichte und mögliche Todesursachen der im Januar 1987 auf Norderney verendeten Austernfischer (Haematopus ostralegus). Seevõgel 9(4):63-69.

Henrik Skov, Finn Danielsen and Jan Durinck, Danish Ornithological Society/Ornis Consult, Vesterbrogade 140, 1620 København V.

SULA 3 (1)

APPENDIX 1.					•						
1987 GROUP	NW	SW	E DM	W DM	SL-H FRG	N-S Frg	NL	B	F	SP	
Divers	0	0	1	6	10	2	16	0	16	0	
Grebes	0	0	2	9	30	0	72	2	50	0	
Fulmar	0	0	0	17	14	1	12	1	6	1	
Gannet	0	0	0	1	1	0	5	0	3	7	
C\Shag	0	0	4	0	0	0	6	2	16	5	
Eider	0	0	48	15	83	4	580	0	3	0	
Scoters	0	0	9	101	185	4	113	0	18	1	
Wildfowl	0	0	345	14	57	14	468	0	29	12	
Waders	0	0	0	10	226	92	1843	10	251	83	
Larus-gulls	0	0	68	106	185	37	452	6	250	140	
Kittiwake	0	0	2	11	12	3	54	ĩ	8	2	
Razorbill	0	0	0	8	3	Ō	13	ī	26	7	
Guillemot	2	0	2	59	55	2	109	2	103	14	
Little Auk	1	0	1	53	2	ō	1	õ	0	ō	
Puffin	0	0	2	1	ī	Ō	ō	Ō	Ō	13	
Total	3	0	485	411	864	159	3744	24	779	285	
km surveyed	6	30	354	177	365	60	371	30	326	180	
n/km	0.5	0.0	1.4	2.3	2.4	2.7	10.1	0.8	2.4	1.6	
		•									
1988 GROUP	NW	<u>с</u> м	E	W	SL-H				P		
1988 GROUP	NW	SW	e Dm	W DM	SL-H FRG	N-S Frg	NL.	В	F	SP	
GROUP Divers	0	SW	 5	DM 5	FRG 10	FRG	NL 6	В	14	SP 0	
GROUP Divers Grebes	0	SW	DM 5 4	DM 5 3	FRG 10 0	FRG 3 0	6	В	14 59	0	
GROUP Divers Grebes Fulmar	0 0 2	SW	DM 5 4 1	DM 5 3 13	FRG 10 0 5	FRG 3 0 5	6 4 72	B	14 59 23	0	
GROUP Divers Grebes Fulmar Gannet	0 0 2 0	SW	DM 5 4 1 0	DM 5 3 13 1	FRG 10 0 5 6	FRG 3 0 5 0	6 4 72 7	В	14 59 23 13	0 0 0 1	- J-73 L
GROUP Divers Grebes Fulmar Gannet C\Shag	0 0 2 0 0	SW	DM 5 4 1 0 7	DM 5 3 13 1 0	FRG 10 0 5 6 0	FRG 3 0 5 0 0	6 4 72 7 1	B	14 59 23	0 0 0	
GROUP Divers Grebes Fulmar Gannet	0 0 2 0 0 1	SW	DM 5 4 1 0	DM 5 3 13 1	FRG 10 0 5 6	FRG 3 0 5 0	6 4 72 7	B	14 59 23 13	0 0 1 2 0	
GROUP Divers Grebes Fulmar Gannet C\Shag Eider Scoters	0 0 2 0 0	SW	DM 5 4 1 0 7	DM 5 3 13 1 0	FRG 10 0 5 6 0	FRG 3 0 5 0 0	6 4 72 7 1	B	14 59 23 13 4 0 6	0 0 0 1 2	, , , , , , , , , , , , , , , , , , ,
GROUP Divers Grebes Fulmar Gannet C\Shag Eider Scoters Wildfowl	0 0 2 0 0 1 0 0	SW	DM 5 4 1 0 7 123	DM 5 3 13 1 0 45	FRG 10 0 5 6 0 88	FRG 3 0 5 0 0 5	6 4 72 7 1 109	В	14 59 23 13 4 0 6 9	0 0 1 2 0	
GROUP Divers Grebes Fulmar Gannet C\Shag Eider Scoters Wildfowl Waders	0 0 2 0 0 1 0 0 0 0	SW	DM 5 4 1 0 7 123 19 20 0	DM 5 3 13 1 0 45 22 11 1	FRG 10 0 5 6 0 88 50	FRG 3 0 5 0 0 5 4 4 14 16	6 4 72 7 1 109 48 43 31	В	14 59 23 13 4 0 6	0 0 1 2 0 1	
GROUP Divers Grebes Fulmar Gannet C\Shag Eider Scoters Wildfowl	0 0 2 0 0 1 0 0	SW	DM 5 4 1 0 7 123 19 20	DM 5 3 13 1 0 45 22 11	FRG 10 0 5 6 0 88 50 24	FRG 3 0 5 0 0 0 5 4 14	6 4 72 7 1 109 48 43	В	14 59 23 13 4 0 6 9	0 0 1 2 0 1 0	
GROUP Divers Grebes Fulmar Gannet C\Shag Eider Scoters Wildfowl Waders	0 0 2 0 0 1 0 0 0 0	SW	DM 5 4 1 0 7 123 19 20 0 134 3	DM 5 3 13 1 0 45 22 11 1	FRG 10 0 5 6 0 88 50 24 24 24	FRG 3 0 5 0 0 5 4 4 14 16	6 4 72 7 1 109 48 43 31	B	14 59 23 13 4 0 6 9 3	0 0 1 2 0 1 0 0	
GROUP Divers Grebes Fulmar Gannet C\Shag Eider Scoters Wildfowl Waders Larus-gulls Kittiwake Razorbill	0 0 2 0 1 0 0 0 0 0 10	SW	DM 5 4 1 0 7 123 19 20 0 134	DM 5 3 13 1 0 45 22 11 1 100	FRG 10 0 5 6 0 88 50 24 24 108	FRG 3 0 5 0 0 5 4 14 16 37	6 4 72 7 1 109 48 43 31 177	B	14 59 23 13 4 0 6 9 3 188	0 0 1 2 0 1 0 0 26	
GROUP Divers Grebes Fulmar Gannet C\Shag Eider Scoters Wildfowl Waders Larus-gulls Kittiwake	0 0 2 0 1 0 0 0 0 0 10 3	SW	DM 5 4 1 0 7 123 19 20 0 134 3	DM 5 3 13 1 0 45 22 11 1 100 33	FRG 10 0 5 6 0 88 50 24 24 24 108 66	FRG 3 0 5 0 0 5 4 14 16 37 9	6 4 72 7 1 109 48 43 31 177 90	В	14 59 23 13 4 0 6 9 3 188 32	0 0 1 2 0 1 0 0 26 2	
GROUP Divers Grebes Fulmar Gannet C\Shag Eider Scoters Wildfowl Waders Larus-gulls Kittiwake Razorbill	0 0 2 0 1 0 0 0 0 10 3 0	SW	DM 5 4 1 0 7 123 19 20 0 134 3 2	DM 5 3 13 1 0 45 22 11 1 100 33 23	FRG 10 0 5 6 0 88 50 24 24 24 24 108 66 18	FRG 3 0 5 5 0 0 5 4 14 16 37 9 3	6 4 72 7 109 48 43 31 177 90 101	В	14 59 23 13 4 0 6 9 3 188 32 247	0 0 1 2 0 1 0 0 26 2 50	
GROUP Divers Grebes Fulmar Gannet C\Shag Eider Scoters Wildfowl Waders Larus-gulls Kittiwake Razorbill Guillemot	0 0 2 0 1 0 0 0 0 0 0 10 3 3 0 15	SW	DM 5 4 1 0 7 123 19 20 0 134 3 2 9	DM 5 3 13 1 0 45 22 11 100 33 23 82	FRG 10 0 5 6 0 88 50 24 24 24 108 66 18 130	FRG 3 0 5 0 0 5 4 14 16 37 9 3 18	6 4 72 7 109 48 43 31 177 90 101 159	В	14 59 23 13 4 0 6 9 3 188 32 247 497	0 0 1 2 0 1 0 0 26 2 50 11	
GROUP Divers Grebes Fulmar Gannet C\Shag Eider Scoters Wildfowl Waders Larus-gulls Kittiwake Razorbill Guillemot Little Auk Puffin Total	0 0 2 0 1 0 0 0 0 0 10 3 0 15 13	SW	DM 5 4 1 0 7 123 19 20 0 134 3 2 9 1	DM 5 3 13 1 0 45 22 11 100 33 23 82 1	FRG 10 0 5 6 0 88 50 24 24 24 108 66 18 130 0	FRG 3 0 5 0 0 5 4 14 16 37 9 3 18	6 4 72 7 1 109 48 43 31 177 90 101 159 4	В	14 59 23 13 4 0 6 9 3 188 32 247 497 0	0 0 1 2 0 1 0 0 26 2 50 11	
GROUP Divers Grebes Fulmar Gannet C\Shag Eider Scoters Wildfowl Waders Larus-gulls Kittiwake Razorbill Guillemot Little Auk Puffin	0 0 2 0 1 0 0 0 10 3 0 15 13 0	SW	DM 5 4 1 0 7 123 19 20 0 134 3 2 9 9 10	DM 5 3 13 1 0 45 22 11 1 100 33 23 82 1 6	FRG 10 0 5 6 0 88 50 24 108 66 18 130 0 0	FRG 3 0 5 0 0 5 4 14 16 37 9 3 3 18 10	6 4 72 7 10 109 48 43 31 177 90 101 159 4 3	В	14 59 23 13 4 0 6 9 3 188 32 247 497 0 0	0 0 1 2 0 1 0 0 26 2 500 11 0 22	